

State Transit Eastern Suburbs

Monday to Friday	Ţ			ب			ل ې	Ъ.			ل ې	ক
^{map} Route Number	324	324	324	324	323	325	324	324	323	325	324	325
A Watsons Bay Military Road	04:40	05:10	05:40	05:59	:	06:12	06:25	:	:	06:45	06:57	07:04
B Vaucluse Heights Old South Head Rd	04:45	05:15	05:45	06:04	:	:	06:31	:	:	:	07:03	:
C Vaucluse Hopetoun Avenue	÷	÷	:	:	:	06:16	÷	:	:	06:50	:	07:09
D Dover Heights Military Road	:	:	:	:	06:10	:	:	:	06:46	:	:	:
E Rose Bay Dover Road	04:50	05:20	05:50	06:09	06:19	06:25	06:37	06:49	06:55	06:59	07:09	07:18
E Double Bay Manning Road	04:58	05:28	05:58	06:18	06:29	06:35	06:47	06:59	07:05	07:09	07:19	07:28
G Edgecliff New South Head Road	05:00	05:30	06:00	06:21	e 06:32	06:38	06:50	07:02	e 07:08	07:12	07:22	07:31
H Kings Cross Bayswater Road	05:04	05:34	06:04	06:26	:	06:43	06:55	07:07	:	07:17	07:27	07:38
City - Town Hall Park Street	05:11	05:41	06:11	06:34	:	06:51	p 07:03	3 p 07:16	÷	p 07:26 p	07:37	p 07:48
J City - Walsh Bay Hickson Road	05:20	05:50	06:20	06:43	:	07:00	07:12	07:25	:	07:35	07:46	07:57

	Monday to Friday (continued)	₽		4	4	4	ل ا	₹				ন্থ	ন্থ
map ref	Route Number	323	324	325	L24	323	324	325	L24	324	323	325	324
۷	Watsons Bay Military Road	:	07:13	07:18	p 07:24	:	07:26	07:30	07:30 p 07:39	07:41	:	07:48	08:02
8	Vaucluse Heights Old South Head Rd	:	07:19	:	p 07:30	:	07:32	:	p 07:45	07:47	:	:	08:08
U	Vaucluse Hopetoun Avenue	:	:	07:23	:	:	:	07:35	:	:	:	07:53	:
۵	Dover Heights Military Road	07:14	:	:	:	07:27	:	:	:	:	07:50	:	:
ш	E Rose Bay Dover Road	07:23	07:25	07:32	p 07:36	07:37		07:46	07:46 p 07:51	07:54	08:00	08:04 (08:15
ш	E Double Bay Manning Road	07:35	07:38	07:47	p 07:49	07:52		08:01	08:01 p 08:04		08:15	08:19	08:30
ט	Edgecliff New South Head Road	e 07:39	07:42	07:51	p 07:53	e 07:56	07:58	08:05	08:05 p 08:08	08:13	e 08:19	08:23	08:33
Ι	Kings Cross Bayswater Road	:	07:49	07:58	:	:	08:05	08:12	:	08:20	:	08:30	08:39
	City - Town Hall Park Street	:	p 07:59	p 08:08 q 08:09	q 08:09	:	p 08:15	p 08:15 p 08:22 q 08:24	q 08:24	p 08:30	:	p 08:40 p 08:49	p 08:49
	J City - Walsh Bay Hickson Road	:	08:08	08:17	:	:	08:24 08:31	08:31	:	08:39	:	08:49	08:58

	Monday to Friday (continued)		Ą		ج	Ą	Ł			Ъ.	Ą	ل ک	Ъ
map ref	[°] Route Number	324	323	325	324	325	324	325	324	325	324	325	324
۷	A Watsons Bay Military Road	08:14	:	08:19	08:34	08:49	09:07	09:19	09:37	09:49	10:07	10:19	10:37
8	B Vaucluse Heights Old South Head Rd	08:20	:	:	08:40	:	09:13	:	09:43	:	10:13	:	10:43
U	C Vaucluse Hopetoun Avenue	:	:	08:24	:	08:54	:	09:24	:	09:54	:	10:24	:
Δ	D Dover Heights Military Road	:	08:20	:	:	:	:	:	:	:	:	:	:
ш	E Rose Bay Dover Road	08:27	08:30	08:35	08:47	0:60	09:1	09:34	9:4	10:04	10:19	10:34	10:49
ш	Double Bay Manning Road	08:40	08:43	08:48	00:60	09:1	09:3	09:4	0:0	10:15	10:30	10:45	11:00
IJ	G Edgecliff New South Head Road	08:43	e 08:46	08:51	09:03	09:18	09:3	09:48	0:0	10:18	10:33	10:48	11:03
Ι	H Kings Cross Bayswater Road	08:49	:	08:57	09:08	09:2	09:3	09:53	0:0	10:23	10:38	10:53	11:08
	City - Town Hall Park Street	p 08:59	÷	p 09:07	p 09:18	p 09:3.	09:4	10:0	0:1	p 10:33	8 p10:33 p10:48 p11:03 p11:18	p 11:03	011:18
-	J City - Walsh Bay Hickson Road	09:08	:	09:16	09:27	09:4	09:5	10:12	0:2	10:42	10:57	11:12	11:27

		ò			\$	5	5	5		う	3	
ap Route Number	325	324	325	324	325	324	325	324	325	324	325	324
A Watsons Bay Military Road	10:49	11:07	11:19	11:37	11:49	12:07	12:19	12:37	12:49	13:07	13:19	13:37
B Vaucluse Heights Old South Head Rd	:	11:13	:	11:43	:	12:13	:	12:43	:	13:13	:	13:43
C Vaucluse Hopetoun Avenue	10:54	÷	11:24	:	11:54	÷	12:24	:	12:54	:	13:24	:
D Dover Heights Military Road	:	:	:	:	:	:	÷	:	:	:	:	:
E Rose Bay Dover Road	11:04	11:19	11:34	11:49	12:04	12:19	12:34	12:49	13:04	13:19	13:34	13:49
	11:15	11:30	11:45	12:00	12:15	12:30	12:45	13:00	13:15	13:30	13:45	14:00
G Edgecliff New South Head Road	11:18	11:33	11:48	12:03	12:18	12:33	12:48	13:03	13:18	13:33	13:48	14:03
	11:23	11:38	11:53	12:08	12:23	12:38	12:53	13:08	13:23	13:38	13:53	14:08
	p 11:33	p 11:48	p 12:03	p 12:18	p 12:33	p 12:48	p 13:03	p 13:18	p 13:33	p 13:48	p 14:03	p 14:18
bad						12:57	13:12	13:27				14:27
Monday to Friday (continued)	ل ا	\$	ক	Ъ	Ş		4			Ŷ	Ŕ	Ş
_{ef} Route Number	325	324	325	324	324	324	325	324	324	324	324	324
A Watsons Bay Military Road	13:49	14:07	14:19	14:32	14:41	:	14:49	:	:	15:02	:	15:12
B Vaucluse Heights Old South Head Rd	:	14:13	:	14:38	14:47	14:52	:	15:02	15:05	15:08	15:13	15:18
Vaucluse Hopetoun Avenue	13:54	÷	14:24	:	:	÷	14:54	÷	:	:	:	:
Dover Heights Military Road	:	:	:	:	:	:	:	:	:	:	:	:
E Rose Bay Dover Road	14:04	14:19	14:34	14:44	14:53	14:58	15:04	15:08	15:11	15:14	15:19	15:24
Double Bay Manning Road	14:15	14:30	14:45	14:55	15:04	15:08	15:14	15:18	15:21	15:24	15:29	15:34
Edgecliff New South Head Road	14:18	14:33	14:48	14:58	15:08	e 15:10	15:18	e 15:20	e 15:23	15:28	e 15:31	15:38
I Kings Cross Bayswater Road	14:23	14:38	14:53	15:03	15:13	:	15:23	:	:	15:33	:	15:43
City - Town Hall Park Street		p 14:48	p 15:03	p 15:13	p 15:23	÷	p 15:33	÷	:	p 15:43	:	p 15:53
D City - Walsh Bay Hickson Road	14:42	14:57	15:12	15:22	15:32	:	15:42	:	:	15:52	:	16:02
Monday to Friday (continued)	4		-45	Ŷ	ক			Ą			ন্থ	
^{ap} Route Number	325	324	324	325	324	324	325	324	324	325	324	324
A Watsons Bay Military Road	15:19	:	15:32	15:39	15:52	:	16:19	16:32	:	16:49	17:07	:
B Vaucluse Heights Old South Head Rd	:	15:33	15:38	:	15:58	16:14	:	16:38	16:48	:	17:13	17:28
C Vaucluse Hopetoun Avenue	15:24	:	:	15:44	:	:	16:24	:	:	16:54	:	:
D Dover Heights Military Road	:	:	:	:	:	:	:	:	:	:	:	:
E Rose Bay Dover Road	15:34	15:39	15:44	15:54	16:04	16:20	16:34	16:44	16:54	17:04	17:19	17:34
E Double Bay Manning Road	15:44	15:49	15:54	16:04	16:14	16:30	16:44	16:54	17:04	17:14	17:29	17:44
G Edgecliff New South Head Road	15:48	e 15:51	15:58	16:08	16:18	16:34	16:48	16:58	17:08	17:18	17:33	17:48
H Kings Cross Bayswater Road	15:53	:	16:03	16:13	16:23	16:39	16:53	17:03	17:13	17:23	17:38	17:53
	p 16:03	:						p 17:12			p 17:47	p 18:02
J City - Walsh Bay Hickson Road	16:12	:	16:22	16:31	16:43	16:58	17:12	17:22	17:32	17:42	17:57	18:11

ч Monday to Friday

Monday to Friday (continued	(ک	P	₽			Ъ Ъ	Ę	₽	ک	₽	ل ې	Ъ.
^{map} Route Number	325	324	325	324	325	324	325	324	325	324	325	324
A Watsons Bay Military Road	17:34	17:52	18:06	18:29	18:46	19:19	19:46	20:19	20:47	21:21	21:49	22:21
B Vaucluse Heights Old South Head Rd	:	17:58	:	18:35	:	19:25	:	20:25	:	21:26	:	22:26
C Vaucluse Hopetoun Avenue	17:39	÷	18:11	:	18:51	:	19:50	:	20:51	:	21:53	:
D Dover Heights Military Road	:	:	:	:	:	:	:	:	:	:	:	:
E Rose Bay Dover Road	17:49	18:04	18:21	18:41	19:01	19:29	19:59	20:29	21:00	21:30	22:00	22:30
E Double Bay Manning Road	17:59	18:14	18:31	18:51	19:10	19:38	20:08	20:38	21:08	21:38	22:08	22:38
G Edgecliff New South Head Road	18:03	18:18	18:35	18:55	19:12	19:40	20:10	20:40	21:10	21:40	22:10	22:40
H Kings Cross Bayswater Road	18:08	18:23	18:40	19:00	19:16	19:44	20:14	20:44	21:13	21:43	22:13	22:43
City - Town Hall Park Street	p 18:17	p 18:32	p 18:49	19:08	19:24	19:51	20:21	20:51	21:20	21:50	22:20	22:50
J City - Walsh Bay Hickson Road	18:26	18:41	18:58	19:17	19:33	20:00	20:30	21:00	21:29	21:59	22:29	22:59

Mon	Monday to Friday (continued) 💩	\$	Ą	Ą	ل ا	Ŷ
^{map} Rout	^{map} Route Number	325	324	324	324	324
A Wats	A Watsons Bay Military Road	22:49	22:49 23:21		23:51 00:22 f 01:15	f 01:15
B Vauc	Vaucluse Heights Old South Head Rd	:	23:26	23:26 23:56 00:27 f 01:20	00:27	f 01:20
C Vauc	C Vaucluse Hopetoun Avenue	22:53	:	:	:	:
D Dove	D Dover Heights Military Road	:	:	:	:	:
E Rose	Rose Bay Dover Road	23:00	23:30	00:00		00:31 f 01:24
F Douk	Double Bay Manning Road	23:08	23:38	00:08	00:38	00:38 f 01:31
G Edge	Edgecliff New South Head Road	23:10	23:40	00:10		00:40 f 01:33
E King	Kings Cross Bayswater Road	23:13	23:43	00:13		00:43 f 01:36
City	City - Town Hall Park Street	23:20	23:50	00:20		00:50 f 01:43
L City	City - Walsh Bay Hickson Road	23:29	23:29 23:59	00:29	00:59	00:59 f01:52

Saturday	-43	¢	¢	¢	¢	¢	\$	¢.	¢	¢.	\$	¢.
r _{ef} Route Number	324	324	324	324	324	324	325	324	325	324	325	324
A Watsons Bay Military Road	04:31	05:01	05:31	06:01	06:31	07:01	07:25	07:45	07:55	08:15	08:25	08:44
B Vaucluse Heights Old South Head Rd	04:36	05:06	05:36	06:06	06:36	07:06	:	07:50	:	08:20	:	08:49
C Vaucluse Hopetoun Avenue	:	:	:	:	:	:	07:29	:	08:00	:	08:30	:
D Dover Heights Military Road	:	:	:	:	:	:	:	:	:	:	:	:
E Rose Bay Dover Road	04:40	05:10	05:40	06:10	06:40	07:10	07:38	07:54	08:09	08:24	08:39	08:53
E Double Bay Manning Road	04:47	05:18	05:48	06:18	06:48	07:18	07:47	08:03	08:18	08:33	08:48	09:03
G Edgecliff New South Head Road	04:49	05:20	05:50	06:20	06:50	07:20	07:49	08:05	08:20	08:35	08:50	09:05
H Kings Cross Bayswater Road	04:53	05:24	05:54	06:24	06:54	07:24	07:53	08:09	08:24	08:39	08:54	09:10
City - Town Hall Park Street	04:59	05:30	00:90	06:30	07:00	07:30	08:00	08:16	08:31	08:47	09:02	09:18
J City - Walsh Bay Hickson Road	05:08	05:39	06:09	06:39	07:09	07:39	08:09	08:25	08:41	08:57	09:12	09:28
Saturday (continued)	Ъ	₽	ج	Ą	ل ا	ج	₽	4	Ą	ج ا	Þ	Ą
ref Route Number	325	324	325	324	325	324	325	324	325	324	325	324
A Watsons Bay Military Road	08:51	09:13	09:20	09:43	09:50	10:13	10:20	10:43	10:50	11:13	11:20	11:43
B Vaucluse Heights Old South Head Rd	:	09:18	:	09:48	:	10:18	:	10:48	:	11:18	:	11:48
C Vaucluse Hopetoun Avenue	08:56	:	09:25	:	09:55	÷	10:25	:	10:55	÷	11:25	:
Dover Heights Military Road	:	:	:	:	:	:	:	:	:	:	:	:
E Rose Bay Dover Road	09:07	09:22	09:37	09:52	10:07	10:22	10:37	10:52	11:07	11:22	11:37	11:52
E Double Bay Manning Road	09:18	09:33	09:48	10:03	10:18	10:33	10:48	11:03	11:18	11:33	11:48	12:03
G Edgecliff New South Head Road	09:20	09:35	09:50	10:05	10:20	10:35	10:50	11:05	11:20	11:35	11:50	12:05
H Kings Cross Bayswater Road	09:25	09:40	09:55	10:10	10:25	10:40	10:55	11:10	11:25	11:40	11:55	12:10
City - Town Hall Park Street	09:33	09:48	10:03	10:18	10:33	10:48	11:03	11:18	11:33	11:48	12:03	12:18
J City - Walsh Bay Hickson Road	09:45	10:00	10:15	10:30	10:45	11:00	11:16	11:31	11:46	12:01	12:16	12:31
Saturday (continued)	¢	₽	ک	ş	ر ک	শ্	Ъ.	ন্ট	¢	ک	শ	৵
nap Route Number	325	324	325	324	325	324	325	324	325	324	325	324
A Watsons Bay Military Road	11:50	12:13	12:20	12:43	12:50	13:13	13:20	13:43	13:50	14:13	14:20	14:43
B Vaucluse Heights Old South Head Rd	:	12:18	:	12:48	:	13:18	:	13:48	:	14:18	:	14:48
C Vaucluse Hopetoun Avenue	11:55	:	12:25	:	12:55	÷	13:25	:	13:55	:	14:25	:
Dover Heights Military Road	:	:	:	:	:	:	:	:	:	:	:	:
E Rose Bay Dover Road	12:07	12:22	12:37	12:52	13:07	13:22	13:37	13:52	14:07	14:22	14:37	14:52
E Double Bay Manning Road	12:18	12:33	12:48	13:03	13:18	13:33	13:48	14:03	14:18	14:33	14:48	15:03
G Edgecliff New South Head Road	12:20	12:35	12:50	13:05	13:20	13:35	13:50	14:05	14:20	14:35	14:50	15:05
H Kings Cross Bayswater Road	12:25	12:40	12:55	13:10	13:25	13:40	13:55	14:10	14:25	14:40	14:55	15:10
City - Town Hall Park Street	12:33	12:48	13:03	13:18	13:33	13:48	14:03	14:18	14:33	14:48	15:03	15:18
City - Walsh Bay Hickson Road	12:46	13:01	13:16	13:31	13:46	14:01	14:16	14:31	14:46	15:01	15.16	15:31

New South Head Road to Edgecliff & City

² Saturday

Saturday (continued)	Ą	P	Ą	Ą	P	₽	P	P P	Ą	৵	P	Ъ Ъ
^{map} Route Number	325	324	325	324	325	324	325	324	325	324	325	324
A Watsons Bay Military Road	14:50	15:13	15:20	15:43	15:50	16:13	16:20	16:44	16:52	17:15	17:23	17:45
B Vaucluse Heights Old South Head Rd	:	15:18	:	15:48	:	16:18	:	16:49	:	17:20	:	17:50
C Vaucluse Hopetoun Avenue	14:55	:	15:25	:	15:55	:	16:25	:	16:57	:	17:27	:
D Dover Heights Military Road	:	:	:	:	:	:	:	:	:	:	:	:
E Rose Bay Dover Road	15:07	15:22	15:37	15:52	16:07	16:22	16:37	16:53	17:09	17:24	17:39	17:54
E Double Bay Manning Road	15:18	15:33	15:48	16:03	16:18	16:33	16:48	17:04	17:19	17:34	17:49	18:04
G Edgediff New South Head Road	15:20	15:35	15:50	16:05	16:20	16:35	16:50	17:06	17:21	17:36	17:51	18:06
H Kings Cross Bayswater Road	15:25	15:40	15:55	16:10	16:25	16:40	16:55	17:11	17:26	17:41	17:56	18:11
City - Town Hall Park Street	15:33	15:48	16:03	16:18	16:33	16:48	17:03	17:18	17:33	17:48	18:03	18:18
City - Walsh Bay Hickson Road	15:46	16:01	16:16	16:31	16:46	17:01	17:16	17:31	17:46	18:01	18:16	18:31

	Saturday (continued)	لې ا	ন্দ	Ą	Ą	ج ا	Ą	Ŀ	Ą	Ą	ې لې	Ą	Ą
map ref	ref Route Number	325	324	325	324	325	324	325	324	325	324	325	324
۷	A Watsons Bay Military Road	17:53	18:20	18:37	19:14	19:37	20:14	20:41	21:11	21:39	22:11	22:39	23:11
8	Vaucluse Heights Old South Head Rd	:	18:25	:	19:19	:	20:19	:	21:16	:	22:16	:	23:16
U	Vaucluse Hopetoun Avenue	17:57	:	18:41	:	19:41	:	20:45	:	21:43	:	22:43	:
۵	Dover Heights Military Road	:	:	:	:	:	:	:	:	:	:	:	:
ш	Rose Bay Dover Road	18:09	18:29	18:53	19:23	19:53	20:23	20:57	21:20	21:50	22:20	22:50	23:20
u.	Double Bay Manning Road	18:19	18:39	19:03	19:33	20:03	20:33	21:05	21:28	21:58	22:28	22:58	23:28
ש	Edgecliff New South Head Road	18:21	18:41	19:05	19:35	20:05	20:35	21:07	21:30	22:00	22:30	23:00	23:30
Ξ	Kings Cross Bayswater Road	18:26	18:46	19:10	19:40	20:10	20:40	21:10	21:33	22:03	22:33	23:03	23:33
	City - Town Hall Park Street	18:33	18:53	19:16	19:46	20:16	20:46	21:16	21:39	22:09	22:39	23:09	23:39
-	City - Walsh Bay Hickson Road	18:46	19:05	19:26	19:56	20:26	20:56	21:26	21:49	22:19	22:49	23:19	23:49

Saturday (continued)	₽	Ą	Ą	Ą	Þ
ef Route Number	324	324	324	324	324
A Watsons Bay Military Road	23:41	23:41 00:11	00:41	00:41 01:11 02:11	02:11
B Vaucluse Heights Old South Head Rd	23:46	00:16	00:46	00:16 00:46 01:16 02:16	02:16
C Vaucluse Hopetoun Avenue	:	:	:	:	:
D Dover Heights Military Road	:	:	:	:	:
E Rose Bay Dover Road	23:50	00:20	00:50	01:20	02:20
E Double Bay Manning Road	23:58	00:28	00:57	01:27	02:27
G Edgecliff New South Head Road	00:00	00:30	00:59	01:29	02:29
H Kings Cross Bayswater Road	00:03	00:33	01:02	01:32	02:32
City - Town Hall Park Street	00:00	00:39	01:08	01:38	02:38
J City - Walsh Bay Hickson Road	00:19		01:17	00:48 01:17 01:47 02:47	02:47

Wittents from the stand stand 324 324 324 324 324 324 324 324 324 325 324 325 324 325 324 325 324 325 324 325 324 325 324 325 324 325 324 325 324 325 324 325 324 325 324 325 324 325 324 325 324 325 324 325 324 325 324 323 325 324 323 325 324 323 325 324 323 325 325 325 325 325 325 325 325 325 325 325 325 326 32	Sunday & Public Holidays	P	Ъ Ч	Ą	ل ې	Ą	Ą	Ą	¢	Ą	Þ	Ą	Ъ
Watchen Fleiption 0701 0731 0816 0823 0834 0814 0911 0923 Vauchuse Hoeption Miltary Road .	^{map} Route Number	324	324	324	324	324	324	325	324	325	324	325	324
Varduse Heights Old South Head Rol 07.06 07.35 08.05 08.21 08.55 09.17 Varduse Heights Allow 03.55 09.17 Varduse Heights Millery Read 06.16 66.48 07.10 07.48 08.35 08.35 09.30 09.35 0		:	:	07:01	07:31	08:01	08:16	08:28	08:45	08:54	09:11	09:22	09:41
Variable Bay Naming Read m <th>Vaucluse Heights Old South Head R</th> <th>:</th> <th>:</th> <th>07:06</th> <th>07:36</th> <th>08:06</th> <th>08:21</th> <th>:</th> <th>08:50</th> <th>:</th> <th>09:17</th> <th>:</th> <th>09:47</th>	Vaucluse Heights Old South Head R	:	:	07:06	07:36	08:06	08:21	:	08:50	:	09:17	:	09:47
Dover Heights Military Road End End<		:	:	:	:	:	:	08:32	:	08:58	:	09:28	:
Rose Bay Dover Road 06:08 06:38 07:10 07:40 08:10 08:25 08:26 09:03 09:34 09:05 01:01 00:01 00:02 00:05 00:31 00:34 00:33 09:34 00:34 <th></th> <th>:</th>		:	:	:	:	:	:	:	:	:	:	:	:
Double Bay Manning Road 06:16 06:16 06:46 07:18 07:34 08:33 08:33 08:33 08:33 09:33 09:33 09:33 09:33 09:33 09:33 09:33 09:34 00:33 09:34 00:33 09:34 00:33 09:34 09:33 09:34 09:33 09:34 09:35 09:31 09:34 00:35 00:34 00:35 00:35 00:35 00:33 00:34 00:35 00:34 00:35 00:34 00:35 00:34 00:35 00:34 00:35 00:34 00:35 00:34 00:35 00:34 00:35 00:34 00:35 00:34 00:35 00:34 00:35 00:34 00:35 00:34 00:35 00:34 00:35 00:34 00:35 00:34 00:35 00:35 00:35 00:34 00:35 00:34 00:35 00:34 00:35 00:35 00:35 00:35 00:35 00:35 00:35 00:35 00:35 00:35 00:35 00:3		06:08	06:38	07:10	07:40	08:10	08:25	08:40	08:54	09:08	09:23	09:38	09:53
Edgediff New South Head Road 06:18 06:48 07:20 07:50 08:24 05:95 06:25 06:53 05:95 06:35 06:36 07:30 08:34 06:39 06:35 06:36 07:30 08:30 08:35 08:35 09:35 09:35 09:35 09:35 09:36 00:35 00:35 00:35 00:36 <th< th=""><th></th><th>06:16</th><th>06:46</th><th>07:18</th><th>07:48</th><th>08:18</th><th>08:33</th><th>08:48</th><th>09:03</th><th>09:18</th><th>09:33</th><th>09:48</th><th>10:03</th></th<>		06:16	06:46	07:18	07:48	08:18	08:33	08:48	09:03	09:18	09:33	09:48	10:03
Kings Cross Baywater Raad 06:22 07:24 07:54 08:33 08:54 09:09 09:24 09:39 09:34 09:36 09:31 09:44 00:35 00:34 00:34 00:34 00:34 00:34 00:34 00:34 00:34 00:34 00:34 00:35 00:34 00:35 00:34 00:35 00:34 00:35 00:34 00:35 00:34 00:35 00:35 00:34 00:35 00:35 00:36 00:37 00:37 00		06:18	06:48	07:20	07:50	08:20	08:35	08:50	09:05	09:20	09:35	09:50	10:05
Ctry - Town Hall Park Street 06:28 06:58 07:30 08:33 08:33 09:35 09:26 09:41 09:26 09:41 09:26 09:41 09:26 09:41 09:26 00:11 Sunday & Public Holidays Cont 05 0 05:30 07:06 07:38 08:03 08:33 08:53 09:10 09:26 09:41 09:55 01:1 Sundation Read 09:52 00:11 00:22 00:41 10:52 11:11 11:22 11:11 11:22 11:11 12:22 12:11 12:22 Vauctuse Holpitro Matem 00:53 00:33 00:34 10:03 10:03 11:12 11:12 11:12 11:12 11:12 11:12 12:12 12:23 12:33		06:22	06:52	07:24	07:54	08:24	08:39	08:54	60:60	09:24	09:39	09:54	10:09
Ctry- Walsh Bay Hickon Road 06:36 07:06 07:38 08:08 08:33 08:53 09:10 09:26 09:11 09:56 011 Sturtday & Public Holidays (cont) IS I <thi< th=""><th>City - Town Hall Park Street</th><th>06:28</th><th>06:58</th><th>07:30</th><th>08:00</th><th>08:30</th><th>08:45</th><th>00:60</th><th>09:16</th><th>09:31</th><th>09:46</th><th>10:01</th><th>10:16</th></thi<>	City - Town Hall Park Street	06:28	06:58	07:30	08:00	08:30	08:45	00:60	09:16	09:31	09:46	10:01	10:16
Sunday & Public Holidays (cont)	J City - Walsh Bay Hickson Road	06:36	07:06	07:38	08:08	08:38	08:53	09:10	09:26	09:41	09:56	10:11	10:26
Sunday & Public Holidays (cont) E													
Route Number 325 324 323 324 323 324 323 324 323 324 323 324 323 324 323 324 323 324 323 324 323 324 323 324 323 324 323 324 323 324 323 324 323 324 323 324 325 <t< th=""><th>Sunday & Public Holidays (cont)</th><th>\$</th><th>\$</th><th>لا</th><th>\$</th><th>\$</th><th>لا</th><th>Ę</th><th>₹</th><th>(fr</th><th>لا</th><th>لې</th><th>ঞ</th></t<>	Sunday & Public Holidays (cont)	\$	\$	ل ا	\$	\$	ل ا	Ę	₹	(fr	ل ا	ل ې	ঞ
Watsons Bay Military Road 09:52 10:11 10:25 10:11 11:12 11:14 11:22 12:11 12:23 Vaucluse Heights Old South Head Rd 09:55 10:17 0.047 11:17 11:17 12:17 12:17 Vaucluse Heights Military Road 09:58 10:28 10:28 10:28 10:28 12:23 12:31 2:31 2:31 2:31 2:31 2:31 2:31 2:31 2:31 2:31 2:31 2:31 2:31 2:31 2:33 2:38 2:33 2:48 2:23 2:38 2:33 1:48 1:23 1:28 1:23 2:31 2:31 2:31 2:31 2:31 2:31 2:31 2:34 2:33 2:48 2:33 2:48 2:33 2:48 2:33 2:48 2:54 2:54 2:54 2:54 2:54 2:54 2:54 2:54 2:54 2:54 2:54 2:54 2:54 2:54 2:54 2:56 2:56 2:56 2:56 2:56	map Route Number	325	324	325	324	325	324	325	324	325	324	325	324
Vaucluse Heights Old South Head Rd 10:17 11:17 11:17 12:17 Vaucluse Heights Military Road </th <th>-</th> <th>09:52</th> <th>10:11</th> <th>10:22</th> <th>10:41</th> <th>10:52</th> <th>11:11</th> <th>11:22</th> <th>11:41</th> <th>11:52</th> <th>12:11</th> <th>12:22</th> <th>12:41</th>	-	09:52	10:11	10:22	10:41	10:52	11:11	11:22	11:41	11:52	12:11	12:22	12:41
Vauchuse Hopetoun Avenue 09:58 10:28 11:28 11:58 12:28 Dover Heights Military Road	Vaucluse Heights Old South Head R	:	10:17	:	10:47	:	11:17	:	11:47	:	12:17	:	12:47
Dover Heights Military Road		09:58	:	10:28	:	10:58	:	11:28	:	11:58	:	12:28	:
Rose Bay Dover Road 10:08 10:23 10:33 10:33 10:33 10:33 11:33 11:33 11:33 11:33 11:33 11:33 12:34 12:33 12:34 <th></th> <th>:</th>		:	:	:	:	:	:	:	:	:	:	:	:
Double Bay Manning Road 10:18 10:33 10:48 11:03 11:18 11:35 11:48 12:03 12:33 12:33 12:33 12:33 12:33 12:33 12:33 12:33 12:33 12:33 12:33 12:33 12:34 12:32 12:44 12:33 12:34 13:32 13:14 12:32 13:14 13:32 13:14 13:32 13:14 13:32 13:14 13:32 13:14 13:32 13:14 13:32 13:14 13:32 13:14 13:32 13:14 13:32 13:1		10:08	10:23	10:38	10:53	11:08	11:23	11:38	11:53	12:08	12:23	12:38	12:53
Edgediff New South Head Road10:2010:3510:5611:3011:3211:5012:3612:3512:59Kings Cross Bayswater Road10:2410:3110:4711:0211:1711:3211:4712:0212:3413:02City - Town Hall Park Street10:3110:4711:0211:1711:3211:4712:0212:3413:02City - Walsh Bay Hickson Road10:3110:4711:0211:1711:3211:4712:0212:1412:5212:1413:52Sunday & Public Holidays (cont)EEEEEEEEEEEESunday & Public Holidays (cont)EBBBH:15212:1412:2212:1412:5212:1412:52Sunday & Public Holidays (cont)EBBBBBEBBBBBBBNations Bay Military Road12:5213:1113:2213:4113:5214:1114:2214:4713:5715:1713:57Vaucluse Heights Old South Head Rd13:1713:2514:1114:2214:4715:2315:1715:2315:3415:32Vaucluse Heights Military Road13:2433:5333:414:1714:1714:1715:1715:17Naucluse Heights Military Road13:2514:1714:2314:17	_	10:18	10:33	10:48	11:03	11:18	11:33	11:48	12:03	12:18	12:33	12:48	13:03
Kings Cross Bayswater Road10:2410:3910:5411:3011:3711:3711:3711:3712:3012:3413:30City - Town Hall Park Street10:3110:4711:0211:1711:3211:4712:0212:1712:3212:4713:02City - Walsh Bay Hickson Road10:3110:4711:0211:1711:3211:4712:0212:1712:3212:4713:02Sunday & Public Holidays (cont)(a)(a)(a)(a)(a)(a)(a)(a)(a)(a)(a)(a)Number325324325324325324325324325324325324325Vaucluse Heights Old South Head Rd13:1713:4714:1714:3214:4115:22Vaucluse Heights Military Road13:2813:2713:4713:5814:4715:17Vaucluse Heights Military Road13:2113:2413:5814:4715:17Vaucluse Heights Military Road13:2113:2813:4714:2815:2915:17Vaucluse Heights Military Road13:3113:3214:4814:3215:3215:17Vaucluse Heights Military Road <th></th> <th>10:20</th> <th>10:35</th> <th>10:50</th> <th>11:05</th> <th>11:20</th> <th>11:35</th> <th>11:50</th> <th>12:05</th> <th>12:20</th> <th>12:35</th> <th>12:50</th> <th>13:05</th>		10:20	10:35	10:50	11:05	11:20	11:35	11:50	12:05	12:20	12:35	12:50	13:05
City - Town Hall Park Street 10:31 10:47 11:02 11:17 11:32 11:47 12:02 12:17 12:32 12:47 13:02 City - Walsh Bay Hickson Road 10:31 10:47 11:02 11:14 11:52 11:44 11:52 12:14 12:59 13:14 Sunday & Public Holidays (cont) Image: State		10:24	10:39	10:54	11:09	11:24	11:39	11:54	12:09	12:24	12:39	12:54	13:09
City- Walsh Bay Hickson Road 10:41 10:59 11:41 11:59 12:44 12:59 12:44 12:59 13:14 Sunday & Public Holidays (cont) Image <	City - Town Hall Park Street	10:31	10:47	11:02	11:17	11:32	11:47	12:02	12:17	12:32	12:47	13:02	13:17
Sunday & Public Holidays (cont) Image: Mathematic Holidays (cont) Image: Holidays (cont) </th <th>J City - Walsh Bay Hickson Road</th> <th>10:41</th> <th>10:59</th> <th>11:14</th> <th>11:29</th> <th>11:44</th> <th>11:59</th> <th>12:14</th> <th>12:29</th> <th>12:44</th> <th><u>اب</u></th> <th>13:14</th> <th>13:29</th>	J City - Walsh Bay Hickson Road	10:41	10:59	11:14	11:29	11:44	11:59	12:14	12:29	12:44	<u>اب</u>	13:14	13:29
Sunday & Public Holidays (cont) Image: Sundays (cont) <													
Route Number325324325324325324325324325324325Watsons Bay Military Road12:5213:1113:2213:4113:5214:1114:2214:4114:5215:1115:22Vaucluse Heights Old South Head Rd13:1713:4714:1714:4715:17Vaucluse Heights Old South Head Rd13:1713:2813:4713:5814:1714:4715:17Vaucluse Hopetoun Avenue12:5813:2813:2813:5814:1714:2815:28Dover Heights Military Road13:2813:3313:3813:5314:0814:2814:5815:2815:28Dover Heights Military Road13:2813:3313:4814:0814:2814:5815:2815:28Dover Heights Manning Road13:1813:3313:3414:0814:2814:2814:5915:2815:2815:28Edgecliff New South Head Road13:2113:3313:3414:0914:2414:5915:2915:3815:28Kings Cross Bayswater Road13:2213:3913:5414:0914:2414:5915:2915:3915:59Kings Cross Bayswater Road13:2413:3913:5414:0914:2414:59<	Sunday & Public Holidays (cont)	Ч	 -	ব্দ	ج	ক	ক	-ţ	Ъ.	Ą	৵	ক	- \$
Watsons Bay Military Road 12:52 13:11 13:22 13:41 13:52 14:11 14:22 15:11 15:17 Vaucluse Heights Old South Head Rd 13:17 13:47 14:17 15:17 15:17 Vaucluse Heights Old South Head Rd 13:17 13:28 13:58 13:58 14:17 14:53 15:18 15:28 15:28 15:28 15:28 15:28 15:28 15:28 15:28 15:28 15:28 15:28 15:28 15:28 15:28 15:28 15:28 15:28 15:28 15:38 15:28 15:38 15:38 15:38 15:38 15:18 15:38 15:38 15:18 15:38 15:38 15:18 15:38 15:38 15:38 15:38 15:38 15:38 15:38 15:38 15:38 15:38 15:38	ref Route Number	325	324	325	324	325	324	325	324	325	324	325	324
Vaucluse Heights Old South Head Rd 13:17 13:47 14:17 15:17 15:17 Vaucluse Hopetoun Avenue 12:58 13:28 13:28 13:58 14:17 14:53 15:17 15:28 Vaucluse Hopetoun Avenue 12:58 13:28 13:23 13:38 13:53 14:18 14:23 14:53 15:08 15:23 15:38 Rose Bay Dover Road 13:18 13:23 13:38 13:53 14:18 14:23 14:53 15:08 15:23 15:38 15:38 Double Bay Manning Road 13:18 13:33 13:48 14:03 14:13 14:23 14:48 15:03 15:33 15:48 15:33 15:33 15:48 Edgecliff New South Head Road 13:21 13:32 13:54 14:10 14:33 14:48 15:03 15:14 15:33 15:48 Kings Cross Bayswater Road 13:24 13:53 13:54 14:09 14:24 14:35		12:52	13:11	13:22	13:41	13:52	14:11	14:22	14:41	14:52	15:11	15:22	15:41
Vaucluse Hopetoun Avenue 12:58 13:28 13:28 13:28 14:28 14:58 15:28 Dover Heights Military Road 15:28 15:28	Vaucluse Heights Old South Head R	:	13:17	:	13:47	:	14:17	:	14:47	:	15:17	:	15:47
Dover Heights Military Road	-	12:58	:	13:28	:	13:58	:	14:28	:	14:58	:	15:28	:
Rose Bay Dover Road 13:08 13:23 13:53 14:08 14:23 14:53 15:08 15:23 15:33 Double Bay Manning Road 13:18 13:33 13:48 14:03 14:18 14:33 14:48 15:03 15:18 15:33 15:48 Edgecliff New South Head Road 13:20 13:35 13:50 14:05 14:24 14:35 14:50 15:05 15:20 15:35 15:50 Kings Cross Bayswater Road 13:22 13:39 13:54 14:09 14:24 14:35 14:50 15:05 15:20 15:55 15:50 Kings Cross Bayswater Road 13:22 13:39 13:54 14:09 14:24 14:50 15:05 15:36 15:56 15:56 City - Town Hall Park Street 13:32 13:47 14:02 14:12 14:32 14:47 15:02 15:34 15:36 15:56 15:67 15:62 15:67 15:62 15:67 15:62 15:62 City - Walsh Bay Hickson Road 13:34 13:59 14:14 14:59 15:14 15:29 15:14 15:29		:	:	:	:	:	:	:	:	:	:	:	:
Double Bay Manning Road 13:18 13:33 13:48 14:03 14:18 14:33 15:03 15:18 15:33 15:48 15:33 15:48 15:03 15:18 15:33 15:48 15:33 15:48 15:33 15:33 15:48 15:33 15:33 15:33 15:33 15:33 15:35 15:30 15:36 15:30 15:35 15:30 15:36 <th16:02< th=""></th16:02<>		13:08	13:23	13:38	13:53	14:08	14:23	14:38	14:53	15:08	15:23	15:38	15:53
Edgecliff New South Head Road 13:20 13:35 13:50 14:05 14:50 15:05 15:20 15:35 15:50 Kings Cross Bayswater Road 13:24 13:39 13:54 14:09 14:24 14:50 15:09 15:24 15:39 15:54 City - Town Hall Park Street 13:32 13:47 14:02 14:17 14:32 14:47 15:02 15:32 15:39 15:54 City - Town Hall Park Street 13:32 13:47 14:02 14:17 14:32 14:47 15:02 15:32 15:37 16:02 City - Walsh Bay Hickson Road 13:59 14:14 14:29 14:59 15:14 15:29 16:14		13:18	13:33	13:48	14:03	14:18	14:33	14:48	15:03	15:18	15:33	15:48	16:03
Kings Cross Bayswater Road 13:24 13:39 13:54 14:09 14:24 14:54 15:09 15:24 15:39 15:54 City - Town Hall Park Street 13:32 13:47 14:02 14:17 14:32 14:47 15:02 15:17 15:32 15:47 16:02 City - Walsh Bay Hickson Road 13:44 13:59 14:14 14:29 14:44 14:59 15:14 15:29 15:14 15:29 16:14		13:20	13:35	13:50	14:05	14:20	14:35	14:50	15:05	15:20	15:35	15:50	16:05
13:32 13:47 14:02 14:17 14:32 14:47 15:02 15:17 15:32 15:47 16:02 13:44 13:59 14:14 14:29 14:44 14:59 15:14 15:29 15:44 15:59 16:14		13:24	13:39	13:54	14:09	14:24	14:39	14:54	15:09	15:24	15:39	15:54	16:09
13:44 13:59 14:14 14:29 14:44 14:59 15:14 15:29 15:44 15:59 16:14	City - Town Hall Park Street	13:32	13:47	14:02	14:17	14:32	14:47	15:02	15:17	15:32	15:47	16:02	16:17
	J City - Walsh Bay Hickson Road	13:44	13:59	14:14	14:29	14:44	14:59	15:14	15:29	15:44	15:59	16:14	16:29

Sunday & Public Holidays

9

New South Head Road to Edgecliff & City

Sunday & Public Holidays (cont)	Ą	ব্দ	P P	P P	Ą	Ą	P	Ъ Ъ	Ą	Ţ	P	4
^{map} Route Number	325	324	325	324	325	324	325	324	325	324	324	325
A Watsons Bay Military Road	15:52	16:11	16:22	16:42	16:53	17:12	17:23	17:43	17:58	18:13	18:28	18:43
B Vaucluse Heights Old South Head Rd	:	16:17	:	16:48	:	17:18	:	17:49	:	18:19	18:34	:
C Vaucluse Hopetoun Avenue	15:58	:	16:28	:	16:59	:	17:29	:	18:03	:	:	18:47
D Dover Heights Military Road	:	:	:	:	:	:	:	:	:	:	:	:
E Rose Bay Dover Road	16:08	16:23	16:38	16:54	17:09	17:24	17:39	17:55	18:11	18:24	18:39	18:55
E Double Bay Manning Road	16:18	16:33	16:48	17:04	17:19	17:34	17:49	18:04	18:19	18:32	18:47	19:03
G Edgediff New South Head Road	16:20	16:35	16:50	17:06	17:21	17:36	17:51	18:06	18:21	18:34	18:49	19:05
H Kings Cross Bayswater Road	16:24	16:39	16:54	17:10	17:25	17:40	17:55	18:10	18:25	18:38	18:53	19:09
City - Town Hall Park Street	16:32	16:47	17:02	17:18	17:33	17:48	18:02	18:16	18:31	18:44	18:59	19:15
J City - Walsh Bay Hickson Road	16:44	16:59	17:14	17:30	17:45	18:00	18:12	18:26	18:41	18:54	19:09	19:25

Sunday & Public Holidays (cont)	Ą	ব্দ	ج	ব্দ	Ą	₹	ج	₽	Ą
^{map} Route Number	324	325	324	325	324	325	324	325	324
A Watsons Bay Military Road	19:14 1	19:43	20:14	20:43	21:11	1 21:39 2	22:11	22:39	
B Vaucluse Heights Old South Head Rd		:	20:20	:	21:16	:	22:16	:	23:16
C Vaucluse Hopetoun Avenue	:	19:47	÷	20:47	:	21:43	:	22:43	:
D Dover Heights Military Road	:	:	:	:	:	:	:	:	:
E Rose Bay Dover Road	19:25	19:55	20:25		21:20	21:50	22:20	22:50	23:20
E Double Bay Manning Road	19:33	20:03	20:33		21:28	21:58	22:28	22:58	23:28
G Edgecliff New South Head Road	19:35	20:05	20:35	21:05	21:30	22:00		23:00	23:30
H Kings Cross Bayswater Road	19:39	20:09	20:39		21:33	22:03	22:33	23:03	23:33
City - Town Hall Park Street	19:45		20:45		21:39	22:09		23:09	
J City - Walsh Bay Hickson Road	19:54		20:54		21:47	22:17		23:17	

ref Route Number	324	324	324	324	324	325	324	324	324	324	324	324
J City - Walsh Bay Hickson Road	05:35	06:05	:	06:30	:	:	06:54	:	07:14	:	07:29	07:36
City - Town Hall Park Street	05:44	06:14	÷	06:39	:	:	p 07:03	:	p 07:23	:	p 07:38	p 07:45
H Kings Cross Bayswater Road	05:51	06:21	:	06:48	:	:	07:13	:	07:33	:	07:48	07:55
G Edgecliff Interchange	05:56	06:26	06:43	06:56	07:00	07:06	07:21	07:31	07:41	07:49	07:56	08:03
F Double Bay Manning Road	05:58	06:28	06:46	06:59	07:03	07:09	07:24	07:34	07:44	07:52	07:59	08:06
E Rose Bay Dover Road	06:05	06:36	06:54	07:07	07:11	07:17	07:32	07:42	07:52	08:00	08:07	08:14
Dover Heights Military Road	:	:	:	:	:	:	:	:	:	:	:	:
C Vaucluse Hopetoun Avenue	:	:	:	:	:	07:25	:	:	:	:	:	:
	06:09	06:40	06:58	07:11	07:15	:	07:38	07:48	07:58	08:06	08:13	08:20
A Watsons Bay Military Road	06:14	06:46	:	07:17	:	07:30	07:44	07:54	08:04	:	08:19	:
			[[[[[[[
Monday to Friday (continued)		Ą	Ą		Ą	Ą	ę	ł	Ą	Ą		
ref Route Number	324	325	324	324	325	324	325	324	325	324	325	324
J City - Walsh Bay Hickson Road	:	07:48	07:58	:	08:18	08:28	08:42	08:57	09:12	09:27	09:42	09:57
City - Town Hall Park Street	:	p 07:57	p 08:07	:	p 08:27	p 08:37	p 08:51	b 09:06	p 09:21	p 09:36	p 09:51	p 10:06
H Kings Cross Bayswater Road	:	08:08	08:18	:	08:38	08:48	09:02	09:17	09:32	09:47	10:02	10:17
G Edgecliff Interchange	08:11	08:16	08:26	08:36	08:46	08:56	09:11	09:26	09:41	09:56	10:11	10:26
E Double Bay Manning Road	08:14	08:19	08:29	08:39	08:49	08:59	09:14	09:29	09:44	09:59	10:14	10:29
E Rose Bay Dover Road	08:22	08:27	08:37	08:47	08:57	09:08	09:23	09:38	09:53	10:08	10:23	10:38
D Dover Heights Military Road	:	:	:	:	:	:	:	:	:	:	:	:
C Vaucluse Hopetoun Avenue	:	08:35	÷	:	00:00	:	09:32	:	10:02	:	10:32	:
B Vaucluse Heights Old South Head Rd	08:28	÷	08:43	08:53	:	09:14	:	09:44	:	10:14	:	10:44
A Watsons Bay Military Road	:	08:41	08:49	:	09:11	09:20	09:37	09:50	10:07	10:20	10:37	10:50
Monday to Friday (continued)	Ъ	(f)		ব্দ	¢	ব্দ	ج	جا ا	Ą	ب		Ъ.
ref Route Number	325	324	325	324	325	324	325	324	325	324	325	324
J City - Walsh Bay Hickson Road	10:12	10:27	10:42	10:57	11:12	11:27	11:42	11:57	12:12	12:27	12:42	12:57
City - Town Hall Park Street	p 10:21	p 10:36	p 10:51	p 11:06	p 11:21	p 11:36	p 11:51	p 12:06	p 12:21	p 12:36	p 12:51	p 13:06
H Kings Cross Bayswater Road	10:32	10:47	11:02	11:17	11:32	11:47	12:02	12:17	12:32	12:47	13:02	13:17
G Edgecliff Interchange	10:41	10:56	11:11	11:26	11:41	11:56	12:11	12:26	12:41	12:56	13:11	13:26
E Double Bay Manning Road	10:44	10:59	11:14	11:29	11:44	11:59	12:14	12:29	12:44	12:59	13:14	13:29
E Rose Bay Dover Road	10:53	11:08	11:23	11:38	11:53	12:08	12:23	12:38	12:53	13:08	13:23	13:38
D Dover Heights Military Road	÷	÷	÷	:	:	:	÷	÷	:	:	÷	÷
C Vaucluse Hopetoun Avenue	11:02	:	11:32	:	12:02	:	12:32	:	13:02	:	13:32	:
B Vaucluse Heights Old South Head Rd Mittane Bound Militane Bound		11:14	 75.11	11:44 11:50	 70.01	12:14	 75.01	12:44 12:50		13:14	 72.21	13:44 12:50
A WARSUIS DAY WIIITALY NUAU	11.07	02.11	/C.11	00.11	10.21	12.20	10.21	NC.71	10.01	02.01	10.01	00.CI

City & Edgecliff to New South Head Road

	Monday to Friday (continued)	\$	Ą	Ŀ	-4 2	\$	ન્ઇ	-4 ³	ک		Ą		-P
map ref	ref Route Number	325	324	325	324	325	324	325	324	324	325	324	324
5	lickson Road	13:12	13:27	13:42	13:57	14:12	14:27	14:42 1	4:57	15:07	15:17	15:27	15:37
		p 13:21 p	13:36	p 13:51	p 14:06	p 14:21	p 14:36	p 14:51	p 15:06	p 15:16	5:26	o 15:36	p 15:46
Ξ		13:32	13:47	14:02	14:17	14:02 14:17 14:32 14:47 15:02 15:17	14:47	15:02	15:17	15:27	15:37	15:47	15:57
ט	Edgecliff Interchange	13:41	13:56	14:11	14:26	14:41	14:56 1	15:10	15:25	15:35	15:45	15:55	16:05
ш	Double Bay Manning Road	13:44	13:59	14:14	14:29	14:44	14:59	15:13	15:28	15:38	15:48	15:58	16:08
ш	E Rose Bay Dover Road	13:53	14:08	14:23	14:38	14:53	15:09	15:23	15:38	15:48	15:58	16:08	16:18
۵	Dover Heights Military Road	:	:	:	÷	:	:	:	:	:	:	:	÷
U	Vaucluse Hopetoun Avenue	14:02	:	14:32	÷	15:02	:	15:32	:	:	16:06	:	:
ω	B Vaucluse Heights Old South Head Rd	:	14:14	:	14:44	:	15:15	:	15:44	15:54	:	16:13	16:23
٩	A Watsons Bay Military Road	14:07	14:20	14:37	14:50	15:08	15:21	15:38	15:50	:	16:11	16:19	16:29

	Monday to Friday (continued)	Ą	ل ې		Ą	Ą			P		Þ		ل ا
map ref	ref Route Number	323	325	324	325	323	324	324	325	323	324	324	325
-	J City - Walsh Bay Hickson Road	:	15:47	15:57	16:07	:	16:17	16:27	16:36	:	16:43	16:53	17:03
	City - Town Hall Park Street	:	p 15:56	p 16:06 p 16:16	p 16:16	:	p 16:26	p 16:36	p 16:45	:	p 16:55	o 17:05 p	0 17:15
Ξ	Kings Cross Bayswater Road	:		16:18	16:28	:	16:38 16:48	16:48	16:58	:	17:08 17:18 17:28	17:18	17:28
ט	Edgecliff Interchange	16:10	16:16	16:26	16:36	16:40	16:46	16:56	17:06	17:10	17:16	17:26	17:36
ш.	E Double Bay Manning Road	16:13	16:19	16:29	16:39	16:43	16:49		17:09	17:13	17:19	17:29	17:39
ш	E Rose Bay Dover Road	:	16:29	16:39	16:49	:	16:59	17:09	17:19	:	17:29	17:39	17:49
۵	Dover Heights Military Road	16:34	:	÷	:	17:04	:	:	÷	17:34	:	:	:
υ	C Vaucluse Hopetoun Avenue	:	16:37	:	16:57	:	:	:	17:27	:	:	:	17:57
B	B Vaucluse Heights Old South Head Rd	:	:	16:44	:	:	17:04	17:14	:	:	17:34	17:44	:
۷	A Watsons Bay Military Road	:	16:42	16:50	17:02	:	17:10	17:20	17:32	:	17:40	17:50	18:02

Monday to Friday (continued)	Þ	Ą		Ą	ন্হ				₽	Ą	P	
ref Route Number	323	324	325	324	323	324	325	324	324	324	323	325
J City - Walsh Bay Hickson Road	÷	17:13	17:23	17:33	:	17:39	17:39 17:45 17:55	17:55	:	18:07	:	18:15
City - Town Hall Park Street	:	p 17:25	017:25 p17:35	p 17:45	:	p 17:51	o 17:51 p 17:57 p 18:07	p 18:07	:	p 18:19	:	p 18:27
H Kings Cross Bayswater Road	:	17:38	17:48	17:58	:	18:03	18:08	18:18	:	18:30	:	18:38
G Edgecliff Interchange	17:40	17:46	17:56	18:06	18:08	18:11	18:16	18:26	18:31	18:38	18:41	18:46
E Double Bay Manning Road	17:43	17:49	17:59	18:09	18:11	18:14	18:19	18:29	18:34	18:41	18:44	18:49
E Rose Bay Dover Road	:	17:59	18:09	18:19	:	18:24	18:29	18:39	18:44	18:51	:	18:59
D Dover Heights Military Road	18:04	:	:	:	18:32	:	:	:	:	:	19:05	÷
C Vaucluse Hopetoun Avenue	:	:	18:17	:	:	:	18:37	:	:	:	:	19:07
B Vaucluse Heights Old South Head Rd	:	18:04	:	18:24	:	18:29	:	18:44	18:49	18:56	:	:
A Watsons Bay Military Road	:	18:10	18:22	18:30	:	18:35	18:42	18:50	:	19:02	:	19:12

Mond	Monday to Friday (continued)		Ą	Ą	Ą	ন্থ	Ą	Ţ		ব্	Ъ	4	Ą
map Route	^{map} Route Number	324	324	325	324	325	324	325	324	324	325	324	325
J City -	City - Walsh Bay Hickson Road	18:28	18:38	18:48		19:11	19:28	19:43	19:58	20:13		\sim	21:43
City	City - Town Hall Park Street		p 18:47	p 18:57		19:20	19:37	19:52	20:07	20:22			21:52
H Kings	Kings Cross Bayswater Road	18:48	18:58	19:08		19:31	19:46	20:01	20:16	20:31			b 22:01
G Edgec	Edgecliff Interchange		19:06	19:16		19:36	19:51	20:06	20:21	20:36			22:06
F Doub	Double Bay Manning Road		19:09	19:19	19:29	19:39	19:54	20:09	20:24	20:39	21:08		22:08
E Rose B	Rose Bay Dover Road		19:19		19:39	19:49	20:04	20:19	20:34	20:49			22:16
D Dover	Dover Heights Military Road	:	÷	:	:	:	:	:	:	:	:	:	:
C Vauch	Vaucluse Hopetoun Avenue	:	:	19:36	:	19:56	:	20:26	:	:	21:23	:	22:23
B Vauclu	Vaucluse Heights Old South Head Rd	19:14	19:24	÷	19:43	:	20:08	:	20:38	20:53	:	21:50	:
A Watso	A Watsons Bay Military Road	19:20	19:30	19:40	19:48	20:00	20:13	20:30	:	20:58	21:27	21:54	22:27

Monday to Friday (continued) 🛓	Ą	4	Ŷ	4	Ъ.	Ъ	ل ې	ц.
^{map} Route Number	324	325	324	325	324	324	324	324
J City - Walsh Bay Hickson Road	22:13	22:13 22:43 23:13	23:13	23:43 00:13	00:13	00:45	00:45 01:15	f 02:15
City - Town Hall Park Street	22:22	22:52	22:52 23:22	23:52	23:52 00:22	00:54	01:24	f 02:24
H Kings Cross Bayswater Road	b 22:31	b 23:01	b 23:31	b 23:01 b 23:31 b 00:01	b 00:31	b 00:31 b 01:01 b 01:31	b 01:31	:
G Edgecliff Interchange	22:36	23:06	23:36	00:00	00:36	22:36 23:06 23:36 00:06 00:36 01:06 01:36 f 02:36	01:36	f 02:36
E Double Bay Manning Road	22:38	23:08	23:38	00:08	00:38	01:08	01:38	f02:38
E Rose Bay Dover Road	22:46	23:16	23:46	00:16	00:44	01:14	01:44	f 02:44
D Dover Heights Military Road	:	:	:	:	:	:	:	:
C Vaucluse Hopetoun Avenue	:	23:23	:	00:23	:	:	:	:
B Vaucluse Heights Old South Head Rd	22:50	÷	23:50	:	00:48		01:18 01:48 f 02:48	f 02:48
A Watsons Bay Military Road	22:54	23:27	23:54	00:27	00:52	22:54 23:27 23:54 00:27 00:52 01:22 01:52 f 02:52	01:52	f 02:52

Saturday
14

	Saturday (continued)	Ą	Ą	Ą	Ą	Ą	ل ا	Ą	Ł	\$	\$	Ą	Ą
map	ref Route Number	324	325	324	325	324	325	324	325	324	325	324	325
-	J City - Walsh Bay Hickson Road	12:27	12:42	12:57	13:12	13:27	13:42	13:57	14:12	14:27	14:42	14:57	15:12
	City - Town Hall Park Street	12:40	12:55	13:10	13:25	13:40	13:55	14:10	14:25	14:40	14:55	15:10	15:25
т	Kings Cross Bayswater Road	12:50	13:05	13:20	13:35	13:50	14:05	14:20	14:35	14:50	15:05	15:20	15:35
ט	G Edgecliff Interchange	12:59	13:14	13:29	13:44	13:59	14:14	14:29	14:44	14:59	15:14	15:29	15:44
ш	E Double Bay Manning Road	13:02	13:17	13:32	13:47	14:02	14:17	14:32	14:47	15:02	15:17	15:32	15:47
ш	E Rose Bay Dover Road	13:11	13:26	13:41	13:56	14:11	14:26	14:41	14:56	15:11	15:26	15:41	15:56
۵	Dover Heights Military Road	:	:	:	:	:	÷	:	:	:	:	:	:
υ	C Vaucluse Hopetoun Avenue	:	13:34	:	14:04	:	14:34	:	15:04	:	15:34	:	16:04
8	B Vaucluse Heights Old South Head Rd	13:15	:	13:45	÷	14:15	÷	14:45	:	15:15	:	15:45	:
٩	A Watsons Bay Military Road	13:20	13:39	13:50	14:09	14:20	14:39	14:50	15:09	15:20	15:39	15:50	16:09

Saturday (continued)	Ą	-4	ন্থ	ব্দ	ব্দ	ব্দ	শ্ব	Ъ.	Ъ.	ব্দ	ন্থ	Þ
map Route Number	324	325	324	325	324	325	324	325	324	325	324	325
J City - Walsh Bay Hickson Road	15:27	15:42	15:57	16:12	16:27	16:42	16:57	17:12	17:27	17:42	17:58	18:13
City - Town Hall Park Street	15:40	15:55	16:10	16:25	16:40	16:55	17:10	17:25	17:40	17:55	18:10	18:25
H Kings Cross Bayswater Road	15:50	16:05	16:20	16:35	16:50	17:05	17:20	17:35	17:50	18:05	18:20	18:35
G Edgecliff Interchange	15:59	16:14	16:29	16:44	16:59	17:14	17:29	17:44	17:59	18:14	18:29	18:44
E Double Bay Manning Road	16:02	16:17	16:32	16:47	17:02	17:17	17:32	17:47	18:02	18:17	18:32	18:47
E Rose Bay Dover Road	16:11	16:26	16:41	16:56	17:11	17:26	17:41	17:56	18:11	18:26	18:41	18:56
D Dover Heights Military Road	:	:	:	:	:	÷	:	:	:	:	:	:
C Vaucluse Hopetoun Avenue	:	16:34	:	17:04	:	17:34	:	18:04	:	18:34	:	19:04
B Vaucluse Heights Old South Head Rd	16:15	÷	16:45	:	17:15	÷	17:45	:	18:15	:	18:45	:
A Watsons Bay Military Road	16:20	16:39	16:50	17:09	17:20	17:39	17:50	18:09	18:20	18:39	18:50	19:09

Saturday (Saturday (continued)	Ą	Ъ	4	4	4	4	4	ন্থ	ব্দ	4	Ъ Ъ	- 45
map Route Number	nber	324	325	324	325	324	325	324	325	324	325	324	325
J City - Walsh	Bay Hickson Road	18:28	18:43	18:58	19:13	19:28	19:43	20:10	20:37	21:07	7 21:07 21:37 22:07	22:07	22:37
City - Town	City - Town Hall Park Street	18:40	18:55	19:10	19:25	19:40	19:55	20:21	20:48	b 21:17	b 21:47	b 22:17	b 22:47
H Kings Cross	H Kings Cross Bayswater Road	18:50	19:05	19:20	19:35	19:50	20:05	20:30	20:57	:	:	:	:
G Edgecliff Interchange	terchange	18:59	19:14	19:29	19:44	19:59	20:10	20:35	21:02	21:31	22:01	22:31	
F Double Bay	Double Bay Manning Road	19:02	19:17	19:32	19:47	20:01	20:12	20:37	21:04	21:33	22:03	22:33	23:03
E Rose Bay Dover Road	wer Road	19:11	19:26	19:41	19:56	20:09	20:20	20:45	21:12	21:41	22:11	22:41	
D Dover Heights Military Road	tts Military Road	:	:	:	:	:	:	:	:	:	:	:	:
C Vaucluse Hopetoun Avenue	petoun Avenue	:	19:34	:	20:04	:	20:28	:	21:19	:	22:18	:	23:18
B Vaucluse He	B Vaucluse Heights Old South Head Rd	19:15	:	19:45	:	20:13		20:49		21:45	:	-	:
Matsons Bay Military Road	y Military Road	19:20	19:39	19:50	20:09	20:18	20:33	20:54	21:23	• •	22:22	22:49	23:22

Saturday (continued)	4	4	Ъ.	Ъ.	শ্ব	4	4	ন্ট
ref Route Number	324	325	324	324	324	324	324	324
J City - Walsh Bay Hickson Road	23:07		00:07	23:37 00:07 00:45 01:11 01:31 02:01	01:11	01:31	02:01	03:01
City - Town Hall Park Street	b 23:17	b 23:47	b 00:17	23:17 b $23:47$ b $00:17$ b $00:54$ b $01:20$ b $01:40$ b $02:10$ b $03:10$	b 01:20	b 01:40	b 02:10	b 03:10
H Kings Cross Bayswater Road	:	:	:	:	:	:	:	:
G Edgecliff Interchange	23:31	00:01	00:31	01:05	01:31	01:51	02:21	03:21
F Double Bay Manning Road	23:33	00:03	00:33	01:07 0	01:33	01:53	02:23	03:23
E Rose Bay Dover Road	23:41	00:11	00:39	01:13	01:39	01:59	02:29	03:29
D Dover Heights Military Road	:	:	:	:	÷	:	:	:
C Vaucluse Hopetoun Avenue	:	00:18	:	:	:	:	:	:
B Vaucluse Heights Old South Head Rd	23:45	:	00:43	00:43 01:17 01:43 02:03	01:43	02:03	02:33	:
A Watsons Bay Military Road	23:49	00:22	00:47	23:49 00:22 00:47 01:21 01:47	01:47	02:07	02:37	:

City & Edgecliff to New South Head Road

15 Saturday

ys
iday
님
Publ
જ
Sunday
S
16

Sunday & Public Holidays	Ą	Ą	ل ا	¢	¢	Ą	Ą	Ą	ل ا	Ą	Ą	Ą
^{map} Route Number	324	324	324	324	324	324	325	324	325	324	325	324
J City - Walsh Bay Hickson Road	06:58	07:18	07:48	08:18	08:48	09:15	06:30	09:43	09:58	10:13	10:28	10:43
City - Town Hall Park Street	07:06	07:26	07:56	08:26	08:56	09:24	09:39	09:54	10:09	10:24	10:39	10:54
H Kings Cross Bayswater Road	07:13	07:33	08:03	08:33	09:04	09:33	09:48	10:03	10:18	10:33	10:48	11:03
G Edgecliff Interchange	07:18	07:38	08:08	08:38	60:60	09:38	09:53	10:08	10:23	10:38	10:53	11:08
E Double Bay Manning Road	07:20	07:40	08:10	08:40	09:12	09:41	09:56	10:11	10:26	10:41	10:56	11:11
E Rose Bay Dover Road	07:27	07:47	08:17	08:47	09:22	09:51	10:07	10:21	10:37	10:51	11:07	11:21
D Dover Heights Military Road	:	:	:	:	:	:	:	:	:	:	:	:
C Vaucluse Hopetoun Avenue	:	:	:	:	:	:	10:16	:	10:46	:	11:16	:
B Vaucluse Heights Old South Head Rd	07:31	07:51	08:21	08:51	09:26	09:55	:	10:25	:	10:55	:	11:25
A Watsons Bay Military Road	07:36	07:56	08:26	08:56	09:32	10:01	10:20	10:31	10:50	11:01	11:20	11:31

Sunday & Public Holidays (cont)	\$	ۍ ل	¢.	¢-	¢	ন্চ	ۍ ا	ج ل	¢.	ন্থ	Ъ.	Ъ.
ref Route Number	325	324	325	324	325	324	325	324	325	324	325	324
J City - Walsh Bay Hickson Road	10:58	11:13	11:28	11:43	11:57	12:12	12:27	12:42	12:57	13:12	13:27	13:42
City - Town Hall Park Street	11:09	11:24	11:39	11:54	12:09	12:24	12:39		13:09	13:24	13:39	13:54
H Kings Cross Bayswater Road	11:18	11:33	11:48	12:03	12:18	12:33	12:48	13:03	13:18	13:33	13:48	14:03
G Edgecliff Interchange	11:23	11:38	11:53	12:08	12:23	12:38	12:53	13:08	13:23	13:38	13:53	14:08
E Double Bay Manning Road	11:26	11:41	11:56	12:11	12:26	12:41	12:56	13:11	13:26	13:41	13:56	14:11
E Rose Bay Dover Road	11:37	11:51	12:08	12:23	12:38	12:53	13:08	13:23	13:38	13:53	14:08	14:23
D Dover Heights Military Road	:	:	:	:	:	:	:	:	:	:	:	:
C Vaucluse Hopetoun Avenue	11:46	:	12:17	:	12:47	:	13:17	:	13:47	:	14:17	:
B Vaucluse Heights Old South Head Rd	:	11:55	:	12:27	:	12:57	:	13:27	:	13:57	:	14:27
A Watsons Bay Military Road	11:50	12:01	12:21	12:33	12:51	13:03	13:21	13:33	13:51	14:03	14:21	14:33

	Sunday & Public Holidays (cont)	ব্দ	4	\$	4	ক	ক	4	ব্দ	ক	ل ې	ক	ব্য
map ref	ref Route Number	325	324	325	324	325	324	325	324	325	324	325	324
-	City - Walsh Bay Hickson Road	13:57	14:12	14:27	14:42	14:57	15:12	15:27	15:42	15:57	16:12	16:27	16:42
	City - Town Hall Park Street	14:09	14:24	14:39	14:54	15:09	15:24	15:39	15:54	16:09	16:24	16:39	16:54
т	Kings Cross Bayswater Road	14:18	14:33	14:48	15:03	15:18	15:33	15:48	16:03	16:18	16:33	16:48	17:03
ש	G Edgecliff Interchange	14:23	14:38	14:53	15:08	15:23	15:38	15:53	16:08	16:23	16:38	16:53	17:08
u.	E Double Bay Manning Road	14:26	14:41	14:56	15:11	15:26	15:41	15:56	16:11	16:26	16:41	16:56	17:11
ш	E Rose Bay Dover Road	14:38	14:53	15:08	15:23	15:38	15:53	16:08	16:23	16:38	16:53	17:08	17:23
۵	D Dover Heights Military Road	:	:	:	:	:	:	:	÷	÷	:	:	:
υ	C Vaucluse Hopetoun Avenue	14:47	:	15:17	:	15:47	:	16:17	:	16:47	:	17:17	:
ß	B Vaucluse Heights Old South Head Rd	:	14:57	:	15:27	:	15:57	:	16:27	:	16:57	:	17:27
۷	A Watsons Bay Military Road	14:51	15:03	15:21	15:33	15:51	16:03	16:21	16:33	16:51	17:03	17:21	17:33

Sunday & Public Holidays (cont.) ৬	Ą	Ą	Ą	Ą	Ъ.	Ą	Ą	Ą	₽	Ą	Ŀ
^{map} Route Number	325	324	325	324	325	324	325	324	325	324	325	324
J City - Walsh Bay Hickson Road	16:57	17:12	17:27	17:42	17:57	18:12	18:27	18:42	18:57	19:12	19:27	19:42
City - Town Hall Park Street	17:09	17:24	17:39	17:54	18:09	18:24	18:39	18:54	19:08	19:22	19:37	19:52
H Kings Cross Bayswater Road	17:18	17:33	17:48	18:03	18:18	18:33	18:48	19:03	19:17	19:31	19:46	20:01
G Edgecliff Interchange	17:23	17:38	17:53	18:08	18:23	18:38	18:53	19:08	19:22	19:36	19:51	20:06
E Double Bay Manning Road	17:26	17:41	17:56	18:11	18:26	18:41	18:56	19:11	19:25	19:39	19:54	20:08
E Rose Bay Dover Road	17:38	17:53	18:07	18:21	18:36	18:51	19:06	19:21	19:35	19:49	20:03	20:16
D Dover Heights Military Road	:	÷	:	:	:	:	:	:	:	:	:	:
C Vaucluse Hopetoun Avenue	17:47	:	18:14	:	18:43	:	19:13	:	19:42	:	20:10	:
B Vaucluse Heights Old South Head R	 М	17:57	:	18:25	:	18:55	:	19:25	:	19:53	:	20:20
A Watsons Bay Military Road	17:51	18:03	18:18	18:30	18:47	19:00	19:17	19:30	19:46	19:58	20:14	20:24

Sunday & Public Holidays (cont)	Ą	\$	Ą	¢	¢	¢	Ą	Ą	Ą
map ref Route Number	324	325	324	325	324	325	324	325	324
J City - Walsh Bay Hickson Road	20:12	20:38	21:08	21:38	22:08	22:38	23:08	23:38	00:08
City - Town Hall Park Street	20:21	20:47	21:17	21:47	22:17	22:47	23:17	23:47	00:17
H Kings Cross Bayswater Road	20:30	20:56	21:26	21:56	22:26	22:56	23:26	23:56	00:26
G Edgecliff Interchange	20:35	21:01	21:31	22:01	22:31	23:01	23:31	00:01	00:31
E Double Bay Manning Road	20:37	21:03	21:33	22:03	22:33	23:03	23:33	00:03	00:33
E Rose Bay Dover Road	20:45	21:11	21:41	22:11	22:41	23:11	23:41	00:11	00:39
D Dover Heights Military Road	:	:	:	:	:	:	:	:	:
C Vaucluse Hopetoun Avenue	:	21:18	:	22:18	:	23:18	:	00:18	:
B Vaucluse Heights Old South Head Rd	20:49	:	21:45	:	22:45	:	23:45	:	:
A Watsons Bay Military Road	20:53	21:22	21:49	22:22	22:49	23:22	23:49	00:22	:



Monday to Friday																								
Service	F7	F7	F7	F7	F7	F7	F7	F7	F7	F7	F7	F7	F7	F7	F7	F7	F7	F7	F7	F7	F7	F7	F7	F7
Circular Quay	06:22	06:46	06:59	07:05	07:19 07:29		07:39	07:55	07:59	08:19	08:29	08:55	09:20	10:05	10:40	11:10	11:40	12:10	13:10	13:40	14:10	15:10	16:10	16:40
Garden Island	:	:	:	:	:	:	:	:	:	:	:	:	09:26	10:11	10:46	11:16	11:46	12:16	13:16	13:46	14:16	15:16	:	:
Darling Point	:	:	÷	÷	:	:	:	:	:	:	:	:	:	:	:	:	:	:	:	:	:	:	÷	16:46
Double Bay	:	:	07:14	:	:	07:44	:	:	08:14	:	08:44	:	09:32	:	:	:	:	:	13:22	:	14:22	15:22	16:19	16:51
Rose Bay	06:35	06:57	:	07:16	07:30	:	07:50	08:06	:	08:30	:	90:60	09:39	:	:	:	:	:	13:29	:	14:29	15:29	16:27	16:59
Watsons Bay arr	:	:	:	:	:	:	:	:	:	:	:	:	:	10:22	10:57	11:27	11:57	12:27	13:35	13:55	14:35	15:35	16:35	:
Watsons Bay dep	:	:	:	:	:	:	:	:	:	:	:	:	:	10:35	11:05	11:35	12:07 12:35		13:45	14:15	14:45	15:45	16:45	:
Rose Bay	06:38 07:00	07:00	:	07:20	07:40	:	08:00	08:20	:	08:40	:	09:10	09:43	10:43	11:13	11:43	:	:	:	:	14:55	15:55	:	17:09
Double Bay	06:48	:	07:18	:	:	07:48	:	:	08:18	:	08:48	:	09:51	10:51	11:21	11:51	:	:	:	:	:	:	:	÷
Darling Point	06:54	:	07:24	:	:	07:54	:	:	08:24	:	08:54	:	09:56	:	:	:	:	:	:	:	:	:	:	:
Garden Island	:	:	:	:	:	:	:	:	:	:	:	:	10:02	10:57	11:27	11:57	12:18	12:46	13:56	14:26	15:01	16:01	:	:
Circular Quay	07:01	07:01 07:11 07:37 07:31 07:51 08:07 08:11 08:31 08:37	07:37	07:31	07:51	08:07	08:11	08:31	08:37	08:51 09:07	09:07	09:21	10:07	11:02	09:21 10:07 11:02 11:32 12:02 12:23 12:51	12:02	12:23		14:01	14:01 14:31 15:06 16:06 17:00	15:06	16:06		17:20

Monday to Friday	riday														
Service		F7	F7												
Circular Quay		17:10	17:27	17:30	17:50	17:57	18:10	18:27	18:30	18:57	19:00	19:55	20:55	20:55 21:55F 22:55F	22:55F
Garden Island		:	:	:	:	:	:	:	:	:	:	:	:	:	:
Darling Point		:	17:40	:	:	18:10	:	18:40	:	19:10	:	:	:	:	:
Double Bay		:	17:46	:	:	18:16	:	18:46	:	19:16	:	20:06	21:06	21:06 22:06F 23:06F	23:06F
Rose Bay		17:21	÷	17:43	18:03	:	18:23	:	18:43	:	19:13	20:16	21:16	22:16F 23:16F	23:16F
Watsons Bay	arr	:	:	:	:	:	:	:	:	:	:	:		:	:
Watsons Bay	dep	:	:	:	:	:	:	:	:	:	:	:	:	:	:
Rose Bay		17:29	:	17:49	18:09	:	18:26	:	18:46	:	19:16	20:19	21:19	22:19F 23:19F	23:19F
Double Bay		:	17:49	:	:	18:19	:	18:49	:	19:19	:	:	:	:	:
Darling Point		:	:	:	:	:	:	:	:	:	:	:		:	:
Garden Island		:	:	:	:	:	:	:	:	:	:	:	:	:	:
Circular Quay		17:40	18:04	18:02	18:22	18:34	18:39	19:04	18:59	19:34	19:29	20:32	21:32	22:32F 23:32F	23:32F



Saturday, Sunday & Public Holidays	& Public	Holida	ys																					
Service	F7	F7	F7	F7	F7	F7	F7	F7	F7	F7	F7	F7	F7	F7	F7	F7	F7	F7	F7	F7	F7	F7	F7	F7
Circular Quay	08:35	09:35	09:55	10:05	10:35	10:55	11:05	11:35 11:55	11:55	12:05	12:35	12:55	13:05	13:35	13:55	14:05	14:35	14:55	15:05	15:35	15:55	16:05	16:35	16:55
Garden Island	:	:	10:02	:	:	11:02	:	:	12:02	:	:	13:02	:	:	14:02	:	:	15:02	:	:	16:02	:	:	:
Darling Point	:	:	:	:	:	:	:	:	:	:	:	:	:	:	:	:	:	:	:	÷	:	÷	:	:
Double Bay		:	10:11		:	11:11	:	:	12:11	:	:	13:11	:	:	14:11	:	:	15:11	:	÷	16:11	:	:	17:10
Rose Bay	:	09:46	:	10:16	10:46	:	11:16	11:46	:	12:16	12:46	÷	13:16	13:46	:	14:16	14:46	:	15:16	15:46	:	16:16	16:46	÷
Watsons Bay arr	08:50	09:54	:	10:24	10:54	:	11:24	11:54	:	12:24	12:54	÷	13:24	13:54	:	14:24	14:54	:	15:24	15:54	:	16:24	16:54	:
Watsons Bay dep	00:60	10:00	:	10:30	11:00	:	11:30	12:00	:	12:30	13:00	:	13:30	14:00	:	14:30	15:00	:	15:30	16:00	:	16:30	17:00	:
Rose Bay	09:08	3 10:08	:	10:38	11:08	:	11:38	12:08	:	12:38	13:08	:	13:38	14:08	:	14:38	15:08	:	15:38	16:08	:	16:38	17:08	:
Double Bay	09:16	:	10:14	:	:	11:14	:	:	12:14	:	:	13:14	:	:	14:14	:	:	15:14	:	:	16:14	:	:	17:14
Darling Point	:	:	:	:	:	:	:	:	:	:	:	:	:	:	:	:	:	:	:	:	:	:	:	:
Garden Island	09:22	:	10:23	:	:	11:23	:	:	12:23	:	:	13:23	:	:	14:23	:	:	15:23	:	:	16:23	:	:	:
Circular Quay	09:28	10:19	10:30	10:49	10:19 10:30 10:49 11:19 11:30 11:49 12:19 12:30	11:30	11:49	12:19	12:30	12:49	13:19	13:30	13:49 14:19	14:19	14:30	14:49	15:19	15:30 15:49	15:49	16:19	16:30	16:49	17:19	17:29

Saturday, Sunday & Public Holidays	Public F	łoliday	S					
Service	F7	F7	F7	F7	F7	F7	F7	F7
Circular Quay	17:05	17:35	17:55	18:55	19:55	20:55	21:555	22:55S
Garden Island	:	:	:	:	:	:	:	:
Darling Point	:	:	:	:	÷	:	:	:
Double Bay	:	:	18:06	19:06	20:06		21:06 22:065 23:06S	23:06S
Rose Bay	17:16	17:46	18:16	19:16	20:16	21:16	21:16 22:16S	23:16S
Watsons Bay arr	17:24	17:54	18:26	19:26	20:26	21:26	:	:
Watsons Bay dep	17:30	18:00	18:30	19:30	20:30	21:30	:	÷
Rose Bay	17:38	18:08	:	:		:	22:195 23:195	23:19S
Double Bay	:	:	:	:	:	÷	:	÷
Darling Point	:	:	:	:		:		:
Garden Island	:	:	:	:	:	:	:	:
Circular Quay	17:49	18:19	18:48	19:48	20:48		21:48 22:325 23:32S	23:32S

APPENDIX E

SHARED ZONE GUIDELINES

Technical Direction

Traffic management and road safety practice

Supersedes TTD 2014/003

Design and implementation of shared zones including provision for parking

Audience:
Traffic management staff
Road safety staff
Councils

Definitions

Shared zones are defined under Rule 24 in the NSW Road Rules (2008). A shared zone is a road or network of roads or a road related area where space is shared safely by vehicles and pedestrians and where pedestrian priority and quality of life take precedence over ease of vehicle movement.

Shared zones employ a range of regulatory and non-regulatory treatments to indicate a change in environment and priority. Where parking is provided in a shared zone, it is only allowed in marked bays and must have the relevant signage provided.

Using this Technical Direction:

- A **Category 1** (Cat 1) shared zone is provided on a road related area, has clearly different coloured and textured surface treatments from the surrounding roads, and typically does not have kerbs.
- A **Category 2** (Cat 2) shared zone is provided on a road which includes footpath parking and has substandard footpath widths, retains kerbs and has traffic calming devices and treatments to regulate traffic speeds to 10km/h.

Practice/General

The NSW Government is committed to improving pedestrian safety and amenity. The implementation of applicable shared zones will assist in reducing the incidence of pedestrian death and serious injury. One of the key requirements of shared zones is that they are attractive and interesting public places that reflect local needs and activities.

Shared zones are specifically designed for pedestrian priority and may be appropriate for a road, a network of roads or road related areas where there are comparatively high pedestrian volumes, where the road is narrow and pedestrian access along existing substandard (less than 1.2 metres) footpaths is limited, and/or where on-road parking on one or both sides of the road restricts the free movement of vehicles along the road (especially emergency and service vehicles).

Owner:	General Manager Network NSW	Review date:		July 2018
Authorised by:	Ken Kanofski COO Journey Management	Date:		Page 1 12
RMS 16.045 Printed copies of this document are uncontrolled				



Approvals:

The safest place for pedestrians is on a specific pedestrian facility. A shared zone will only be considered where adequate footpaths cannot be retained within the road reserve and where there are very low numbers of slow moving vehicles. Footpaths can be retained in a shared zone where footway parking is in place.

A shared zone should not look like a normal road environment and requires a self enforcing road environment. Kerbs should generally not be provided in a shared zone to ensure a discernible change in the environment from the surrounding roads, and to facilitate the ease of movement and indicate the priority for pedestrians, especially disabled pedestrians. Existing 'brownfield' roads may be suitable for conversion to Category 1 or 2 shared zones without the removal of existing kerbs if approved by Roads and Maritime Services.

Traffic control devices (ie signs and markings) referred to in this Technical Direction shall meet RMS specifications. Traffic control devices, other than the *Shared zone* (R4-4), *End shared zone* (R4-5), and *Give Way to Pedestrians* (R2-10) signs, will still require council approval through the usual Local Traffic Committee process.

The NSW road rules (Rule 188) permit parking in designated shared zones. A driver can stop in a marked parking bay or designated parking area if the driver is permitted to do so by the road rules and where indicated by a parking bay or sign.

The maximum speed limit in shared zones is always 10 km/h. All speed zones and shared zone schemes must be authorised by RMS as per the delegations under the Roads Act.

Implementation of these guidelines must include community involvement and participation. Shared zones are designed and constructed by local councils in consultation with the local community.

This Technical Direction provides guidelines for all aspects of shared zones, including design and implementation, and for the provision of parking within designated shared zones, and supports the Transport for NSW SS/12/01 shared zone policy.

Guidelines

General

- All new shared zones (Cat 1) must be constructed without kerbs.
- In special circumstances existing roads can be converted to shared zones, without the removal of the
 existing kerbs. Potential reasons for not removing kerbs may include heritage or cost-prohibitive
 constraints. However where existing kerbs are being retained traffic calming devices and a visibly changed
 road environment may need to be used to address vehicle speed. The retention of kerbs requires RMS
 approval.
- All shared zones must display the required regulatory signage and should include pavement markers at each entry point to the area and at each exit point from the area. The entry signage is to be duplicated on both sides of the road, where possible.
- Drivers must give way to pedestrians at all times in shared zones (NSW Road Rule 83). A *Give Way to Pedestrians* (R2-10) sign must be installed below each *Shared zone* (R4-4) sign. A *Give Way to Pedestrians* pavement marking must be installed at each entry to a Category 2 shared zone.
- All shared zones in NSW must display a speed limit of 10 km/h. No other speed limit is allowed. All shared zones in NSW must be authorised by RMS as they are a speed zone.
- Where parking is to be provided in shared zones, *Park In Bays Only* (R5-65) signs must be provided under the shared zone (R4-4) signs at each entry into the shared zone.

TTD 2016-001 Design and implementation of shared zones	Page 2 12

- The parking bays must be marked within the shared zone. The length and width of any parking space must comply with AS2890.5 *Parking Facilities*.
- To ensure compliance with on-street parking for people with disabilities please refer to AS 2890.6-2009 *Parking Facilities.*
- As shared zones are a pedestrian priority environment there should not be any requirement for pedestrian crossings and pedestrian fencing.
- Continuous footpath treatments should be considered. Refer to TD 2013/05.
- All shared zone proposals on existing roads must have consultation with the local community by Council to provide an opportunity for feedback prior to implementation.

Design Principles

The design principles for shared zones need to be defined to ensure the proposed scheme incorporates the necessary features to provide an appropriately safe environment. In particular, the design needs to have an impact which clearly highlights to drivers that there is a change in the road environment and traffic conditions and that the priority is for pedestrians. The design features are required to be implemented in accordance with the Austroads Guide to Traffic Management Part 8: Local Area Traffic Management and the relevant RMS Austroads Guide Supplement. The following table presents the design principles for shared zones.

Features	Information
Street space/ kerb & gutter/ delineation	 The road environment in a shared zone must be changed to ensure that it does not look like a normal road Any delineation and kerbs shall be removed to enhance the sense of pedestrian priority (Cat 1). Where it is not possible to remove the kerbs then the shared zone must be treated to a level where drivers can clearly identify that they are in a different driving environment. Traffic calming or suitable pedestrian friendly treatments must be provided to reduce speeds within the zone where kerbs have been retained.
Entrance/exit points	 Prominent features such as signs, architectural or landscape features must be provided to indicate a change in the street environment and highlight the start/end of the shared zone (Cat 2). A <i>Give Way to Pedestrians</i> pavement marking must be installed (Cat 2 only). Continuous footpath treatments should be considered as entry/exit treatments to assist traffic calming. Refer to TD 2013/05.
Traffic signs	 Regulatory traffic signs as per the requirements of the NSW Road Rules 2008 are required. All entry signs must be provided on both sides of the road, for one or two-way shared zones, to further enhance the changes in environment and priority.
Pavement surface	• The pavement surface shall be changed to highlight the difference in the street environment from the surrounding road network. It must be clearly distinguishable by colour, texture and/or materials. Any exceptions require RMS approval.
Traffic calming features/ treatments	 Traffic calming or suitable treatments must be provided to reduce speeds within the zone where kerbs have been retained to encourage consistently slow driving and ensure compliance with the 10 km/h speed limit. Advisory speed plates are not required to supplement speed hump advisory signs.
Forward visibility	 To encourage drivers to drive with care and comply with the 10km/h speed limit, it is not desirable to have unlimited forward visibility in a shared zone. In locations where it is considered necessary to maintain visibility, a minimum stopping sight distance of 12 metres shall be applied.

TTD 2016-001 Design and implementation of shared zones

Features	Information
Vehicle mix and accessibility requirements	Alternative access for large vehicles such as buses needs to be planned.
	 Access must be designed to safely accommodate emergency vehicles, delivery and garbage trucks.
	Emergency services and Police are to be consulted during the design process.
Car parking	Car parking provisions may need to be altered to suit the scheme.
	 Car parking bays must be marked along the scheme and in accordance with the prescribed lengths and widths in AS 2890.5 and AS 2890.6-2009 <i>Parking Facilities</i>.
	 Car parking spaces that straddle existing kerb and gutter are to be provided in Cat 2 shared zones.
Bicycles	 Cyclists must be able to safely traverse the features provided in the scheme to encourage lower vehicle speeds.
	Traffic calming measures must incorporate features to make them cycle friendly.
	 In one way shared zones, consideration should be given to contra-flow bicycle movements. This provision will increase access for non-motorised transport and must include <i>Bicycles Excepted</i> (R9-3) signs.
	Cyclists need to be aware that they must give way to pedestrians.
Mobility and vision impaired	 Designs must include provision to safely accommodate the needs of the mobility and vision impaired.
requirements	• Refer to AS 1428.4.1 Design for Access and Mobility for detailed design requirements.
Lighting and	Appropriate lighting should be installed for safety and security purposes.
drainage grates	 Appropriate drainage grates should be installed to cater for pedestrian and cyclist use.

Traffic signs

Traffic signs to be used in a shared zone are described in the NSW Road Rules and are illustrated below.

Any traffic calming must display the appropriate warning signage (eg W5-10 *Speed hump*). However the supplementary advisory speed plate is not required on speed hump signage.

Entry signposting is to be duplicated on each side of the road, where possible

In shared zones, signs may be provided on both sides of the road, for one or two-way shared zones, to further enhance the changes in environment and priority.



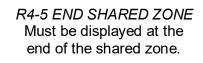
R4-4 SHARED ZONE

- Must be displayed at the start of a shared zone.
- R4-4 may be repeated in combination with R2-10 at additional locations within a shared zone.

END SHARED ZONE

R2-10 GIVE WAY TO PEDESTRIANS

- Must be displayed at the start of a shared zone and below the R4-4 sign.
- R2-10 may be repeated in combination with R4-4



TTD 2016-001 Design and implementation of shared zones

Page 4 | 12



at additional locations within a shared zone.

R5-65 PARK IN BAYS ONLY

- Must be displayed at the start of a shared zone, below the R2-10 sign, when parking is provided.
- May be repeated in isolation at additional locations within a shared zone.

Traffic calming

Traffic calming features or treatments are required within Category 1 and 2 shared zones to reduce vehicle speeds, where a change in the road environment will not work alone. Where kerb and gutter are retained, traffic calming should be used to reduce vehicle speeds and are described in detail in the Austroads Guide to Traffic Management Part 8: Local Area Traffic Management.

There is no requirement to provide pedestrian fencing in shared zones.

Continuous footpath treatments should be considered as entry/exit treatments to assist traffic calming. Refer to TD 2013/05.

Landscaping and street furniture

Carefully located landscape features and street furniture can encourage lower speeds and enhance the experience for pedestrians. Examples of such features are bollards, architectural decorations, seating and lighting. These features can be repeated through the shared zone.

Provision for mobility and vision impaired people

The design for shared zones must safely accommodate the needs of those who are mobility restricted and vision impaired. Features such as tactile paving, hand rails and the careful placement of landscaping and street furniture must be considered during the design process. In shared zones, mobility and vision impaired access to the existing road must be provided and the ability to negotiate traffic calming must also be accommodated. AS 1428.4.1 *Design for Access and Mobility* contains detailed design requirements and must be referred to during the design process.

Shared Zones retaining kerb and gutter (Category 1 and 2)

The following table describes options for non-regulatory features used to help define shared zones to ensure pedestrian safety in shared zones that retain kerb and gutter.

Features	Description
Road narrowing/ kerb extension	 Encourages drivers and cyclists to reduce their speeds Highlights to motorists and cyclists that they are in an area with changed traffic conditions such as lower speeds.

TTD 2016-001 Design and implementation of shared zones	Page 5 12
Printed copies of this document are uncontrolled	

Features	Description
Raised threshold	 Encourages lower speeds. Can also be used to indicate the entry/exit to the zone. There is no requirement to provide pedestrian fencing in shared zones. Continuous footpath treatments should be considered to assist traffic calming. Refer to TD 2013/05.
Change in carriageway surface and texture	• Provides characteristics that distinguish the scheme from other roads. Shared zones require a different road surface along the entire length of the road. Alternate treatments may be considered with Roads and Maritime approval. This must be provided where the existing kerb and gutter is to be retained.
Architectural and landscaping	 Assists in creating a visible change in the street environment. Helps to enhance the quality of the scheme. Creates a prominent feature that clearly highlights the start / end of the scheme. Can be repeated through the shared zone.
Pavement markings	• A <i>Give Way to Pedestrians</i> pavement marking must be provided at each entry.

- Traffic calming features or suitable treatments must be provided to reduce speeds (in zones where kerbs have been retained). There is no requirement to provide pedestrian fencing in shared zones. Continuous footpath treatments should be considered to assist traffic calming. Refer to TD 2013/05.
- In a shared zone with two-way traffic movement where the available travel width is less than 6.0 metres, storage gaps should be provided to allow moving vehicles to pass each other. A convenient position for storage gaps is adjacent to driveways where the loss of parking spaces is minimised. Storage gaps may not be necessary where the street is short and a driver entering at one end of the street is able to see a vehicle entering at the opposite end of that street.
- Give Way to Pedestrians pavement markings must be provided at entry points.
- Enhancements to shared zones may also be considered and include pavement markings such as the pedestrian symbol and the numerals 10 at regular intervals along the existing road length, with traffic calming devices or a changed road environment to maintain a self enforcing 10km/h speed limit.

Parking

- Parking bays that straddle existing kerbs are to be provided only in Category 2 shared zones, subject to approval. Where this is the case:
 - Retaining barrier kerb (Type SA) is acceptable adjacent to parking spaces that have direct access via a driveway from one end. This would limit parking to a maximum of two parallel parking spaces in series between driveways. This will discourage people from driving illegally along the footway to access or leave parking spaces.
 - Providing roll-top kerb (Type RT) is the ideal treatment where parking spaces are not directly
 accessible from a driveway, or where there are long lengths between driveways. This treatment will
 facilitate the provision of three or more parallel parking spaces in series. Alternating short lengths of
 different kerb types along a kerb line should be avoided. This practice may be acceptable if the kerb
 types were separated by driveways.

TTD 2016-001 Design and implementation of shared zones	Page 6 12
Printed copies of this document are uncontrolled	

- Provisions for pedestrian access must be provided for essential services, including property access and letterboxes.
- Utility poles could restrict positioning and access to and from parking bays. The location of parking bays in relation to utility poles needs to be defined to suit the relevant Authority.
- If parking bays are located on each side of the road the width between them must not be less than 3.0 metres to allow vehicles to travel safely along the road or road related area.
- The location of the parking spaces or areas must not compromise sight distances at a shared zone entry point. There are existing mandatory (statutory) restrictions at intersections, road crossings, and traffic signals contained in the NSW Road Rules 2008 and RMS Technical Directions (signposted restrictions). These are applied to ensure that minimum sight distances are provided for road safety purposes.
- The parking spaces, including vehicle access to and from the spaces, are not to affect access to utilities. Utility covers may not be trafficable, so it is important to ensure that car parking does not damage them. Parking spaces and areas should be carefully located so this problem is eliminated or the devices protected.
- It is illegal to drive on the footpath, therefore parking spaces are to be located so they can be accessed without driving on the footpath.
- Trees and shrubs planted in the shared zone could affect positioning and access to and from parking bays, depending on the location and size of the tree or shrub. For safety, it is important to consider whether driver sight distance may be obstructed.
- Parking bays should not restrict access to property entrances.
- Parking bays must be provided in accordance with AS2890.5 and AS 2890.6-2009 *Parking Facilities*. The minimum width must be 2.1 metres and the minimum length must be 6.0 metres for parallel parking spaces.

90 and 45 degrees parking are not considered appropriate in a shared zone. The minimum carriage way widths required for 90 and 45 degrees parking does not adhere to the requirements for a self-enforcing road environment. In addition it is undesirable to have vehicles reversing within a shared zone.

Road safety audits

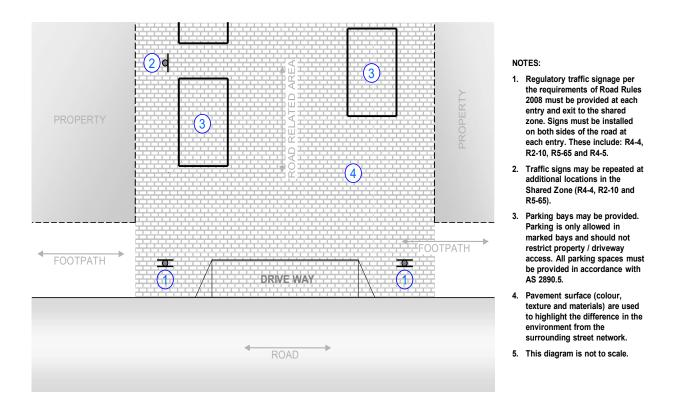
Road safety audits provide a means of identifying and managing road safety risks in a shared zone scheme.

The features provided in shared zones must be safe for all road users. In particular the road safety audit is required to identify issues pertaining to vehicle speeds, movements and pedestrian safety and disability use.

Road safety audits are to be conducted at a number of points during a project, including at the design stage. The project manager must address all the identified deficiencies, prior to construction. A road safety audit is also to be conducted after implementation.

Road safety audits must be completed in accordance with the Austroads Guide to Road Safety Part 6: Road Safety Audits and the relevant RMS Austroads Guide Supplements.

TTD 2016-001 Design and implementation of shared zones	Page 7 12
Printed copies of this document are uncontrolled	



Category 1 shared zone Indicative layout and treatments

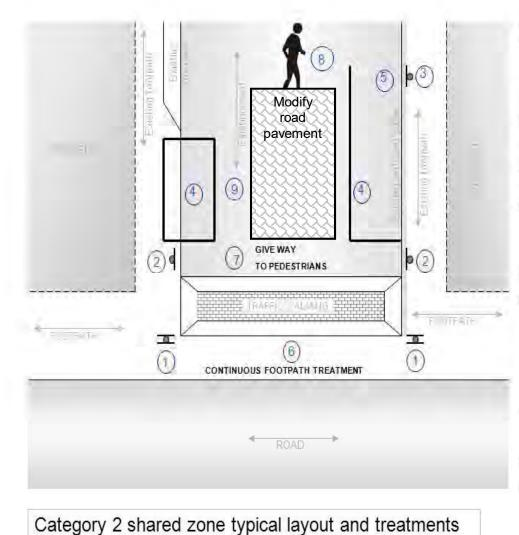


Figure 1. Photo and diagram of a Category 1 shared zone showing regulatory signage, typical layout and treatments. [Note: The No Entry sign is site specific] The photo may have been modified to demonstrate essential elements.



Figure 2. Photo and diagram of a Category 1 shared zone retaining kerb and gutter showing treatments, parking provision, and typical layout. The photo may have been modified to demonstrate essential elements.

TTD 2016-001 Design and implementation of shared zones	Page 9 12



NOTES:

- Regulatory traffic signage per the requirements of Road Rules 2008 must be provided at each entry and exit to the shared zone. Signs must be installed on both sides of the road at each entry. These include: R4-4, R2-10, R5-65 and R4-5.
- No Stopping sign, Must be placed in accordance with the regulations and to ensure parking does not compromise sight distance.
- Traffic signs may be repeated at additional locations in the Shared Zone (R4-4, R2-10 and R5-65).
- 4. Parking bays may be provided over existing kerbs or on road. Parking is only allowed in marked bays and should not restrict property / driveway access. All parking spaces must be provided in accordance with A \$ 2890.5.
- 5. The retention of kerb and gutter requires RMS approval.
- Traffic calming treatments must be provided at regular intervals to maintain vehicle travel speed at no more than 10 km/h. There should not be any general requirement to provide pedestrian fencing in shared zones. Continuous Footpath Treatments should be considered as entry treatments and traffic calming (TD 2013/05).
- A Give Way to Pedestrians pavement marking is to be provided at the entry to the shared zone. (Refer to the Delineation Manual Section 9.)
- Optional PS-4 pedestrian logos may be repeated at intervals.
- Pavement surface (colour, texture and materials) are used along the vehicle path to highlight the difference in the environment from the surrounding street network.
- 10. This diagram is not to scale.



Figure 2. Photo and diagram of a Category 2 shared zone showing treatments, traffic calming, parking provision, and typical layout. 'Give Way' to Pedestrian' pavement marking is optional.

The photo may have been modified to demonstrate essential elements.

Stakeholder consultation

To gain support for the implementation of a shared zone, to ensure compliance with the road rules, and to mitigate any potential conflicts and problems prior to the operation of the scheme, the concept and detailed design of a shared zone must be developed with the participation of the local community. Inclusive in this process is the need to liaise with disability groups.

Consultation with stakeholders such as the Police, emergency services, public transport companies, delivery/ garbage truck operators and local businesses is needed prior to the implementation of the scheme.

It is the responsibility of the local council to deliver an appropriate public awareness campaign and should include a variety of communication channels (eg door knocking, media coverage, placement of posters and signs, distribution of brochures, and public exhibitions). This campaign should advise residents on issues such as where to place garbage bins, and the need to remove them from the shared zone promptly once emptied.

Approval by RMS

The authorisation of a shared zone is not delegated to councils. Shared zones are speed zones and approval to install them must be obtained from RMS in accordance with this policy.

Implementation

The final stage involves implementing the approved scheme on site. Monitoring the implementation by the design team is recommended to ensure consistency with the design objectives and principles.

Post implementation monitoring

A road safety audit is to be conducted after implementation. Local council should also periodically monitor the scheme to assess the effectiveness of the operation of a shared zone.

Action

This Technical Direction must be followed when councils are designing and implementing shared zones.

Updates

To ensure that this Technical Direction and any related guidelines remain current and relevant, minor updates may be made from time to time. Any updates may be obtained from the RMS website using the Traffic & Transport Policies & Guidelines Register which can be found at:

www.rms.nsw.gov.au/doingbusinesswithus/guidelines/documentregister/index.html

Printed copies of this Technical Direction are uncontrolled; therefore the Register should always be checked prior to using this Technical Direction or any related guidelines.